

PRESENTED TO: Advisory Committee DATE: APRIL 22, 2021

WELCOME! Advisory Committee Meeting







Union Street Advisory Committee Members

Advisory Committee Members:

- Tricia Arndt, Office of State Planning
- Sarah Lester, Westside Grows Together
- Adele Meehan, 7th District Neighborhood Planning Council
- Jackie Castaneda, Westside Grows Together
- Nukun, Bangkok House
- Marina Liapis, 3 Stars
- Christa-Bell Josiah, Christa-Bells
- Jack Michael, Jack Michael Hair Salon
- Julie Mundis, Telo Massage
- Robin Robino/ Andrea Wakefield, Mrs. Robinos
- Tom Ogden, Mayor's Office

Advisory Committee Members:

- Donna Gooden, Woodlawn Trustees
- Brian Raughley, Dead Presidents
- Richi Ayala/ Luis Palaez, El Toro/ Papa's
- Jo Pressey, Salon Ollae
- Islanda & Maria Finamore, Sheila's Dreams
- John Constantinou, Walter's Steakhouse
- Tony Latina, Corleto Latino Funeral Home
- Jim Ursomarso, Union Park Auto
- Francesco Vattilana, Union Park Auto
- Dino Thompson, Dino's Ice Cream
- Frank Pagliaro, Frank's Wines
- Susan Collins, Little Italy Neighborhood

Advisory Committee Members (Elected Officials):

- Sen. Sarah McBride
- Sen. S. Elizabeth Lockman
- Rep. Sherry Dorsey Walker
- Rep. Gerald Brady

- Rep. John Mitchell
- Bregetta Fields, City Council
- Yolanda McCoy, City Council
- Christofer Johnson, City Council
- Hon. Michael Purzycki, Mayor



Union Street Advisory Committee Role

Advisory Committee Members:

- Confirm Issues
- Guide Solutions
- Outreach Partner





TODAY'S AGENDA

Project Overview
Discuss Issues and Opportunities
Visioning Outreach
Schedule and Milestones



PROJECT OVERVIEW

Purpose, Limits, Previous Efforts, Goals



Interface Studio LLC

Project Scope of Work

- Community Driven Reconfiguration and Streetscape Concept Study to develop alternatives to improve Union Street's aesthetics and transportation configuration.
- This project is focused on the use of the Public Right of Way and its connections to the overall transportation network.






Project Goals

Making a Great Union Street

- Inviting to all users
- Urban design to respect all transportation modes and provide safe routes
- Beautification
- Improve heat island microclimate
- Destination Street
- Encourage economic revitalization

Each block has a unique personality that needs to be interconnected through common themes and transportation modes





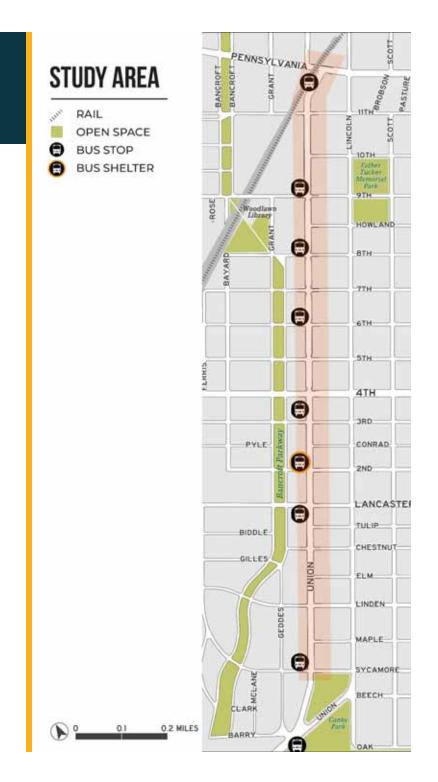
Project Area

- Sycamore St. Pennsylvania Ave.
- ~ 79' right-of-way / ~ 55' curb to curb

Current Corridor Configuration

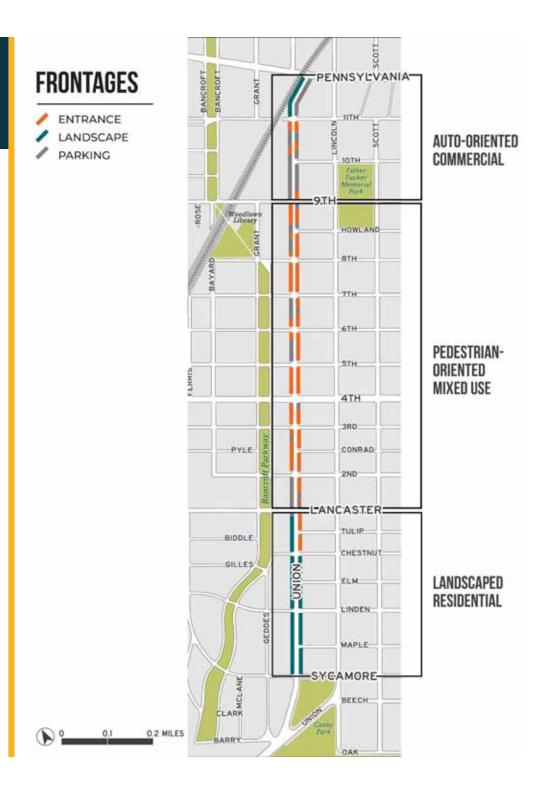
- One Way Southbound with 2 travel lanes
- Southbound bike lane on the left side transitions to sharrows at Maple Street
- 8 bus stops
- Varying sidewalk widths
- On-street parking (parallel and diagonal)
- Overhead utilities and utility cabinets
- Planters, signs, benches, garbage cans





Corridor Sub-Sections:

- Auto-Oriented Commercial
- Pedestrian Oriented Mixed Use
- Landscaped Residential



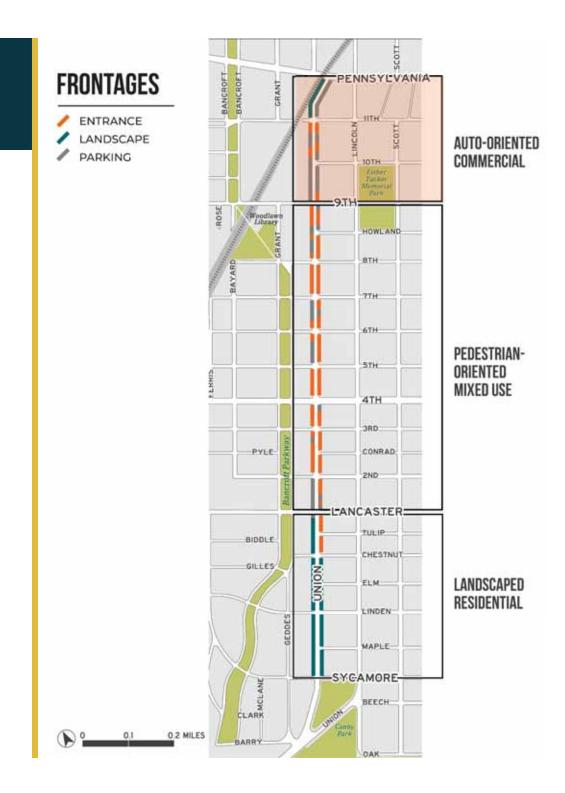


Auto-Oriented Commercial

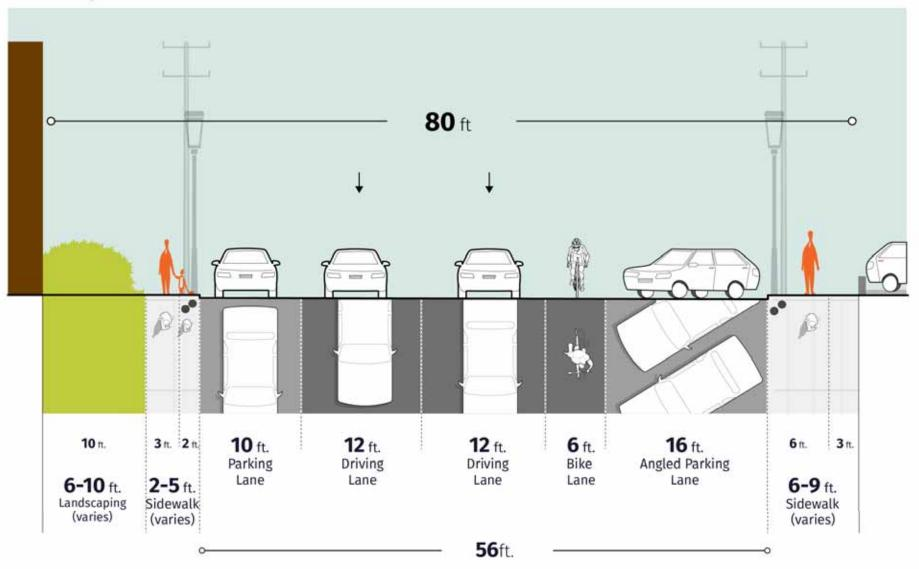
Pennsylvania Avenue – 9th Street

- On-street parking mix of parallel and back-in angled parking
- Some Entrances
- Signalized crosswalk with curb extensions at 9th street
- Wider sidewalks






Union Street - Auto-Oriented Commercial (Pennsylvania Avenue - 9th Street) Existing



HA6 Will need to switch out with new graphic based on measurements. Hernandez, Angie, 12/16/2020

Auto – Oriented Commercial Pennsylvania Avenue – 9th Street



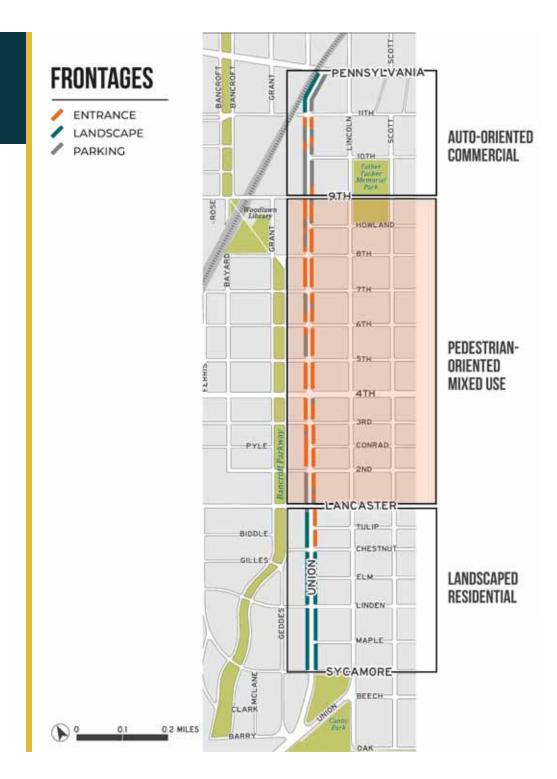


Pedestrian-Oriented Mixed Use

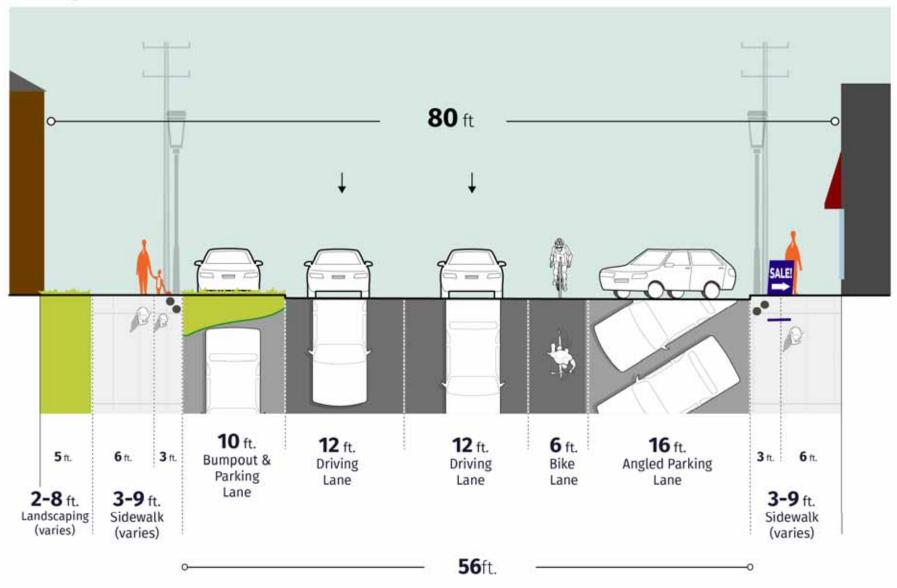
9th Street – Lancaster Avenue

- On-street parking mix of parallel and back-in angled
- Variety of retail/ commercial/ mixed use
- Wider sidewalks
- Many entrances
- Signalized crosswalk with curb extensions at 8th Street, 7th Street
- Signalized crosswalk at 4th Street, 2nd Street, and Lancaster Avenue
- Fire Station on 3rd Street






Union Street - Pedestrian-Oriented Mixed Use (9th Street - Lancaster Avenue) Existing



HA6 Will need to switch out with new graphic based on measurements. Hernandez, Angie, 12/16/2020

Pedestrian – Oriented Mixed Use 9th Street – Lancaster Avenue





Landscaped Residential

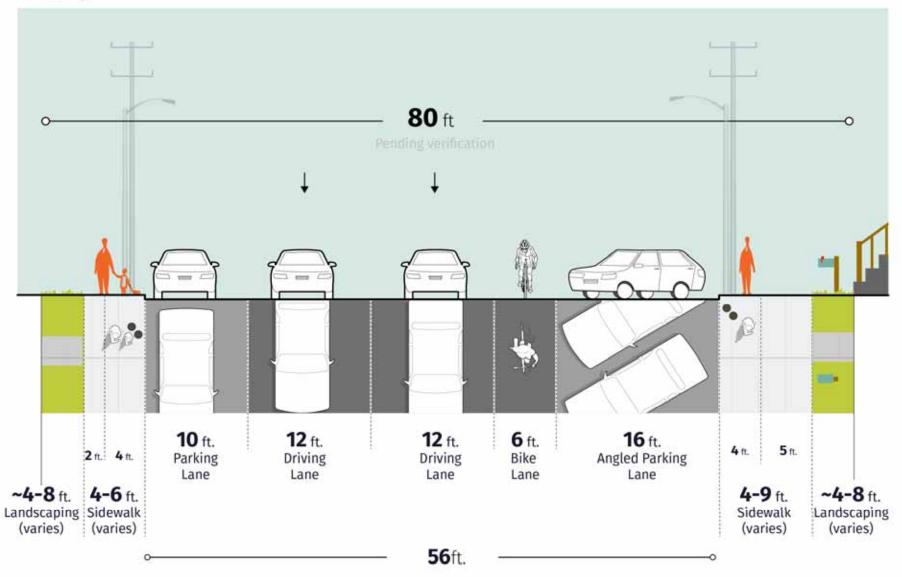
Lancaster Avenue – Sycamore Street

- Mostly residential
- On-street parking mix of parallel and back-in angled
- Narrower sidewalks
- Signalized crosswalk at Linden Street and Maple Street





Union Street - Landscaped Residential (Lancaster Avenue - Sycamore Street) Existing



Landscaped Residential Lancaster Avenue – Sycamore Street









What we heard from the Comp Plan Outreach

WHAT IS A GREAT STREET?

Activity from Wilmington 2028

TOP CHOICES FOR UNION STREET:



DESIRED CHARACTERISTICS FOR UNION STREET:





Pedestrians

- Widen sidewalks
- Gathering spaces to support businesses and livability
- Crossing safety
- ADA upgrades
- Greenery/ Street trees



Bicycles

- Network connectivity
- Bike parking
- Explore two-way facilities
- On-street vs. Separated



_	_	_	
		L	- 1
-	-	۰.	-
0	£	-	

Transit

- Transit amenities
- Maintain service times (floating bus islands)



Personal Vehicles

- Traffic calming/ Speed
- Emergency evacuation route/ Flooding @ PA Ave
- On-street parking
- Two-way conversion?



Freight Vehicles

- Deliveries
- Loading / Unloading

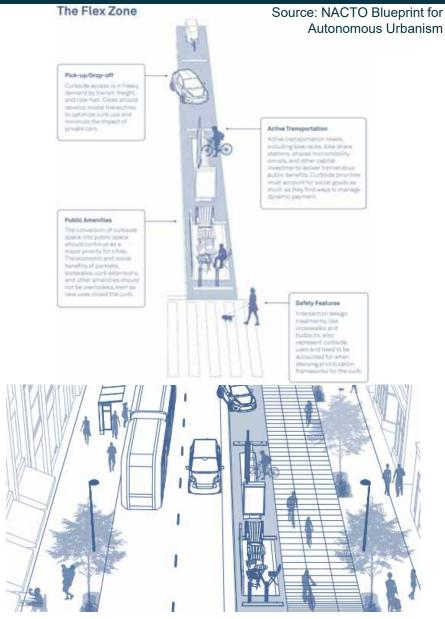
Placemaking / Aesthetics

- Pedestrian Amenities
- Landscaping / Rain Gardens/ Greenery
- Aerial Utilities
- Lighting

Flex Zone / Curb Side Management

- Parklettes Public gathering spaces / Business Space for outdoor dining and retail
- Active Transportation Parking/Docking
- Short term parking: Uber, Loading zones
- EV Charging






• Open Discussion:

- What is great about Union Street? (i.e., what's working well, don't mess with it)
- What is not so great? (i.e., what should change in the redesign)





- Open Discussion:
 - What's the one thing you wish you could do on Union Street that you can't do now?
 - What should the Union Street Corridor look like in 10 years?
 - What issues would you like to see fixed with this study







Help design a better Union Street!

We want to know what you think. There are two ways to learn more about the project and weigh in:



Attend a **live virtual public workshop** on May 19, 2021 from 6:30 to 8:00 p.m.



From May 19 - June 2, 2021 you can give us your input through an **online survey**.



Reconfiguration and Streetscape Improvement Study

Market event and survey through:

- Email
- WILMAPCO Website
- Social media
- Posters in Union Street business windows
- Postcards (doorstep distribution and/or with Union Street takeout orders)

Public Visioning Outreach

- Confirm known issues/needs of Union Street and identify any others.
- Informing the vision of the future Union Street.
- Multiple ways for the public to engage.

Live Virtual Public Workshop:

May 19, 2021 (6:30 pm – 8:00 pm)

Online A-synchronous Activities:

May 19 – June 2, 2021 (Anytime)







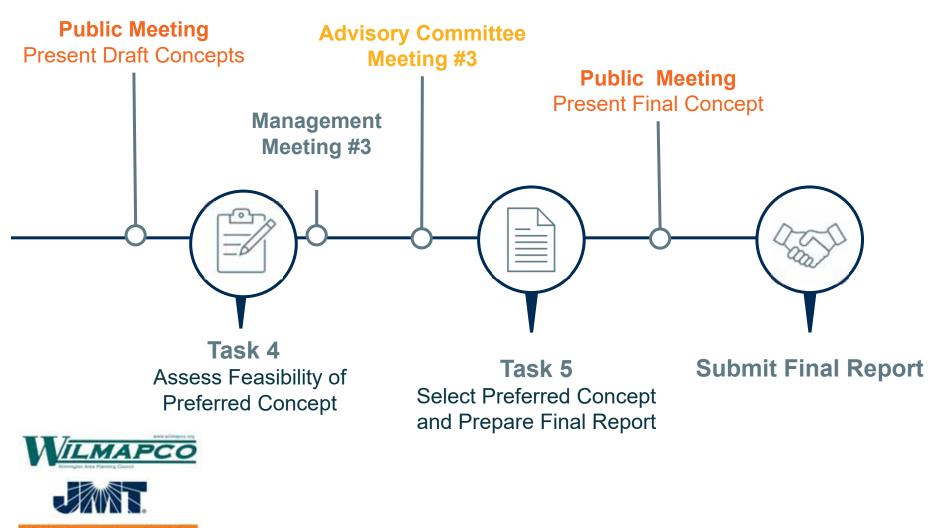


Interface Studio LLC

Schedule and Milestones



Schedule and Milestones



Interface Studio LLC



Contact Information: Dave Gula T: 302.737.6205 x122

E: Dgula@wilmapco.com

Project Website: www.wilmapco.org/unionstreet