







NORTH CLAYMONT AREA MASTER PLAN

COMMUNITY WORKSHOP #1 FEBRUARY 3, 2016

Introduction

To the team and to the Plan

Planning Partners

- The Claymont Community
- WILMAPCO
- New Castle County
- Claymont Renaissance Development Corporation
- Delaware Office of State Planning Coordination
- Delaware Department of Transportation
- DART First State
- Delaware Department of Natural Resources
- Delaware Economic Development Office

Consultant Team

RHODESIDE & HARWELL

Planning / Design /
Community Engagement

WRA

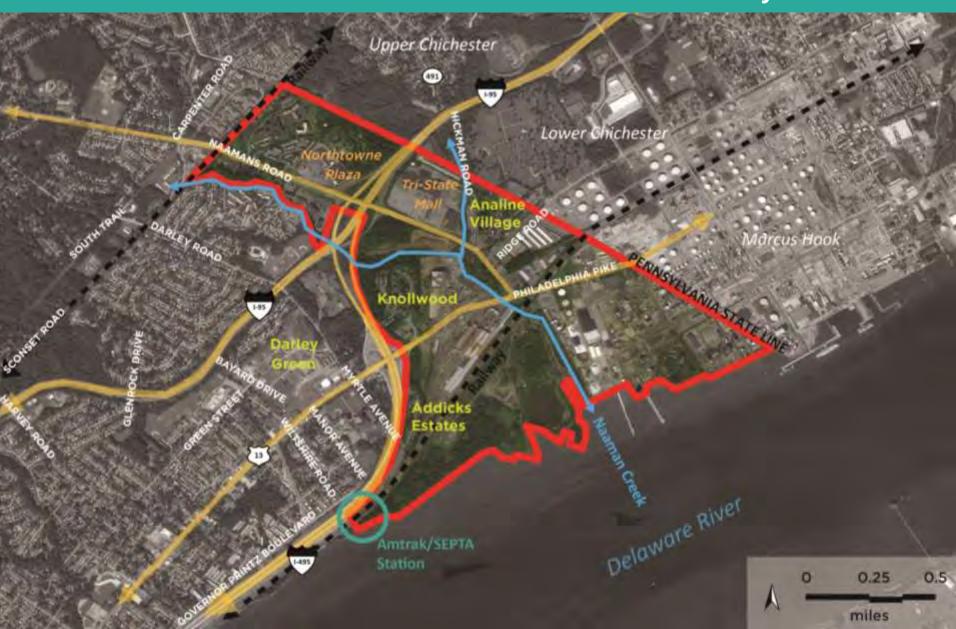
Multi-Modal Transportation Planning / Engineering

W-ZHA

Market and Economic Analysis

Study Area

Study Area



What is a Master Plan?

A master plan is a document that identifies general improvements and infrastructure needed in a specific area. It is intended to guide growth and development over a number of years and in phases.

The North Claymont Area Master Plan will use a collaborative process to create a comprehensive vision for the future that includes consideration of:

Land Use & Design

Community & Economic Development

Transportation

Environment & Open Space

Process

Analyze Existing Conditions Community Visioning Establish Goals (Public Meeting #1) **Create Scenarios Community Input Evaluate Scenarios** + Discussion (Public Meeting #2) **Community Review Select Preferred** + Comment Scenario (Public Meeting #3)

Final Master Plan

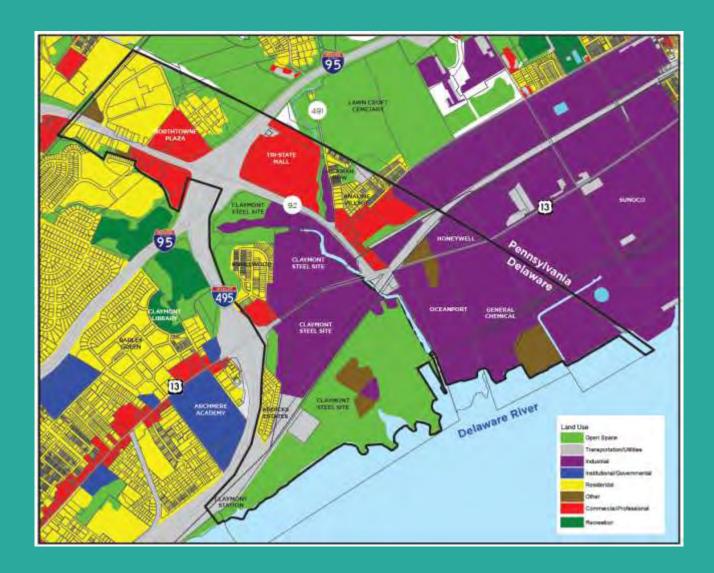
Other Ongoing Projects



2. Existing Conditions

Results of Task 1

Land Use



Mix of land uses:

- Industrial (45%)
- Business/shopping
- Open space
- Homes

Delaware's Strategies for State Policies and Spending has identified the area as the highest priority for future growth and economic development activities.

Transportation: Bus and Train



Three DART bus routes, one SEPTA bus route, and SEPTA commuter rail.

Rt 1 is DART's busiest New Castle County bus route and Rt 113 is SEPTA's busiest suburban route.

A study is being led by DelDOT/DART to design a relocated train station that has expanded parking and meets ADA standards.

Transportation: Streets

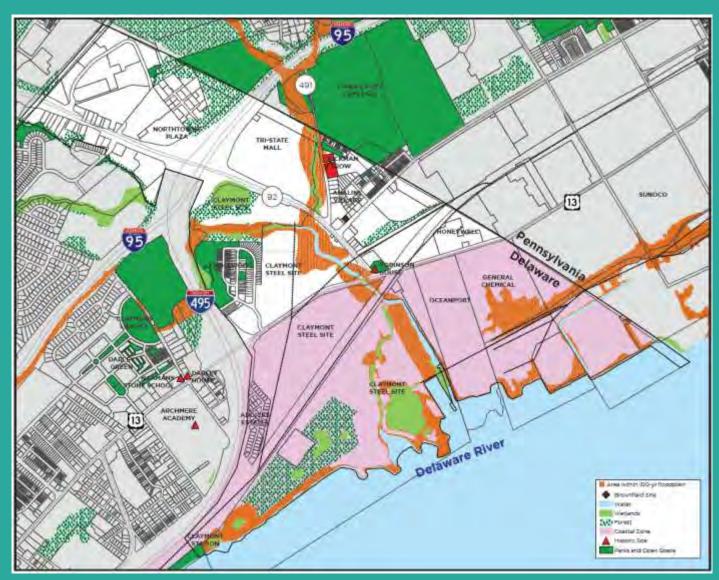


Few walking routes but good highway access.

Funded projects include new sidewalk on Myrtle and Manor Avenues, and safety improvements at I-495 & Naamans Rd.

The **East Coast Greenway** is an off-road, planned (unfunded) walking and bicycling route.

Environment



A handful of parks and open space.

Two National Historic Sites.

Lack of public access to the River and Naamans Creek.

Wetlands, floodplains, and forest, as well as Delaware's Coastal Zone, will influence where and what types of land uses are appropriate.

Market Assessment

Changes in the Study Area



Development Potential

Industrial: 200,000-400,000 square feet of warehouse and distribution space. The market has the potential to support 120,000 to 180,000 square feet of flex space. With the growth of Sunoco, there will likely be interest from manufacturing companies over the next decade.

Office: 50,000-100,000 square feet of office space over the next 10 years (with a relocated rail station and a transit-oriented environment).

Residential: 380-580 multi-family and 60-210 for sale dwelling units over the next 10 years.

Retail: 300,000-500,000 square feet of new retail and eat/drink space.

3.

What We've Learned

Who we have spoken with since Task 1, and what we have heard

We've met with...

A Project Management Committee, made up of representatives from the Partner agencies.

An **Advisory Committee** with:

- Residents
- Local agencies
- Community representatives

Several focus groups,

including:

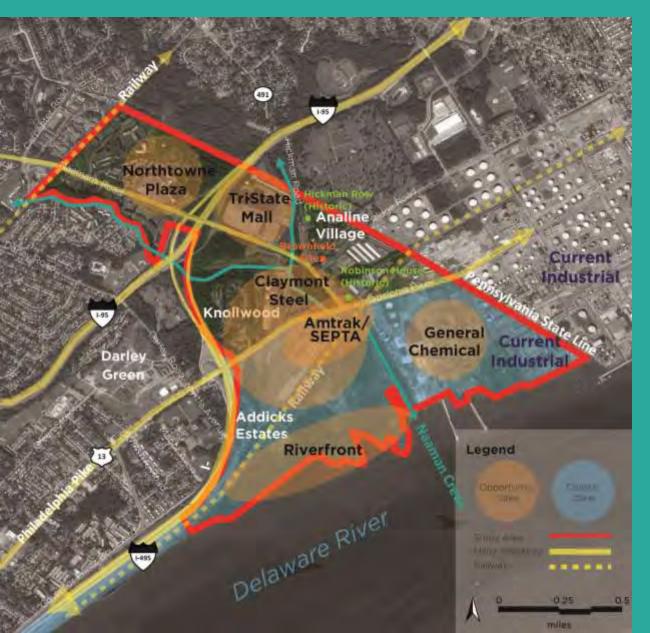
- Community and civic groups
- Regional agencies
- Adjacent jurisdictions
- Property owners
- Developers
- Industry representatives







What we have learned so far



- Jobs
- History
- Housing
- Businesses
- Recreation
- Access
- Transportation
- Environment



Preliminary Draft Community Goals

Based on what we have learned so far

Goals and Objectives

The final version of the goals and objectives will be used to weigh the prosand cons of each scenario during the evaluation process.

GOALS: Broad statements that describe a desired future state.

OBJECTIVES: Specific statements in support of each goal.

DRAFT Goals for your review



Draft Goal: Promote Economic and Business Development

- Provide job opportunities through support for large industry and retail, as well as small, local businesses
- Support job training opportunities (including a potential satellite campus)
- Encourage a greater variety of restaurants, shops, and entertainment destinations



Draft Goal: Create a Safe and Welcoming Community

- Create gateways to the community and improve signage
- Enhance safety of existing neighborhoods
- Buffer existing and new neighborhoods from industrial areas



Draft Goal: Improve Transportation Connections for All

- Promote safe pedestrian and bicycle facilities that do not conflict with industrial movement
- Relocate the train station to become a more convenient and appealing facility
- Encourage development of a multimodal train/bus/bike/walk hub
- Improve bus service within Claymont



Draft Goal: Increase the Network of Open Space and Recreation Facilities

- Provide more public open space and recreation facilities, including parks
- Designate public open space on the waterfront
- Continue the East Coast Greenway and provide more off-road trails



Draft Goal: Encourage Design that Enhances the Existing Community Context

- Promote mixed-use, transit-oriented development
- Preserve and respect the history of the area
- Limit the visibility of surface parking lots and encourage structured parking




Draft Goal: Foster a Variety of Housing

- Encourage housing for 55+ and assisted living facilities
- Include development of housing for a variety of incomes
- Plan for residential areas with views of the waterfront



Draft Goal: Protect and Restore the Environment

- Enhance Naamans Creek waterway
- Minimize air, water, and sound pollution



What are we missing? We want to hear from you!

5.

Tonight's Discussion

We need your feedback on the draft goals and objectives!

Activity

What is most important for a successful project?

- 30 minute discussion followed by a report out
- Questions:
 - 1. What do you like about the area today?
 - 2. What are the things that concern you?
 - 3. How well do the draft goals align with your goals for this area? Are we missing anything?
 - 4. How would you prioritize the draft goals?

Contact Information

Phone: 302-737-6205 ext. 118

Email: claymont@wilmapco.org

Web: www.wilmapco.org/ncamp

Facebook: facebook.com/northclaymont

Before you leave, please <u>sign in</u> and drop off your <u>survey</u>.

Thank you for attending!